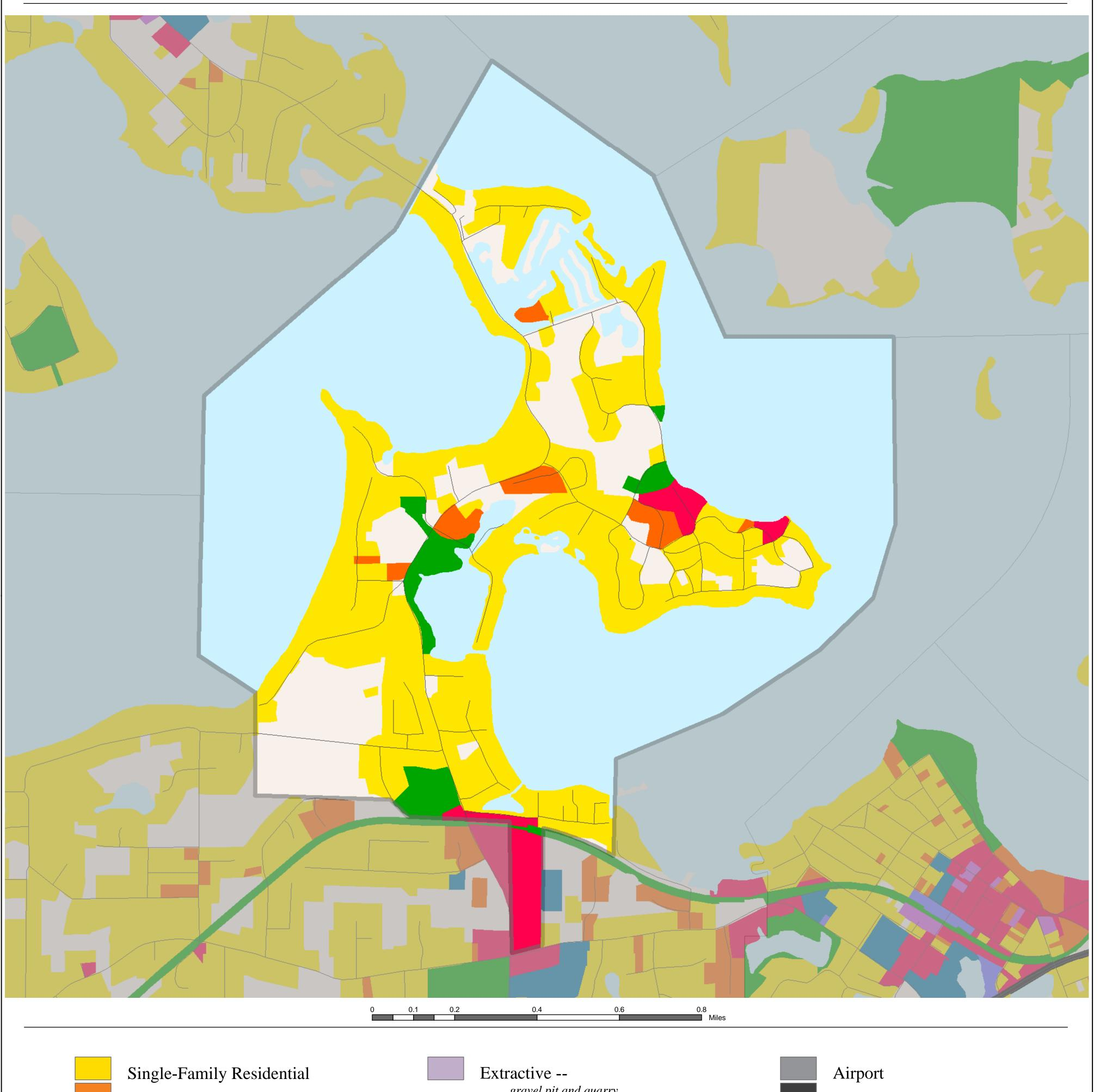
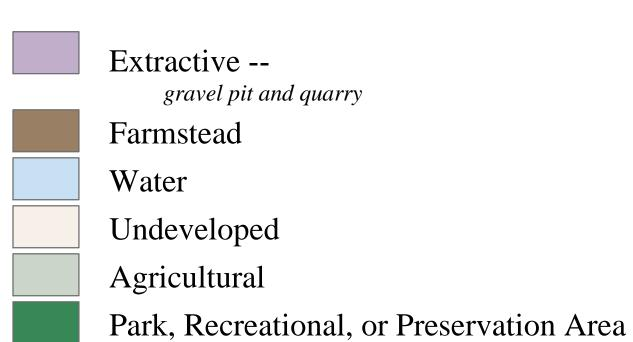
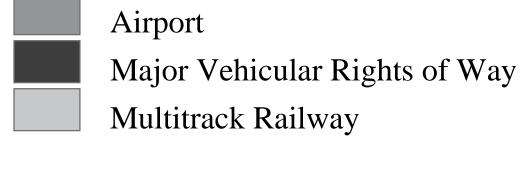
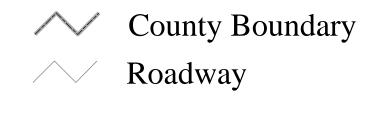
2000 Generalized Land Use Tonka Bay















2000 Aerial Imagery, 1997 Land Use Delineations, The Lawrence Group's Road Centerline Data, 2000 Parcel Data from all Seven Metropolitan Counties, Reverse Directories, Field Checks, Community Feedback