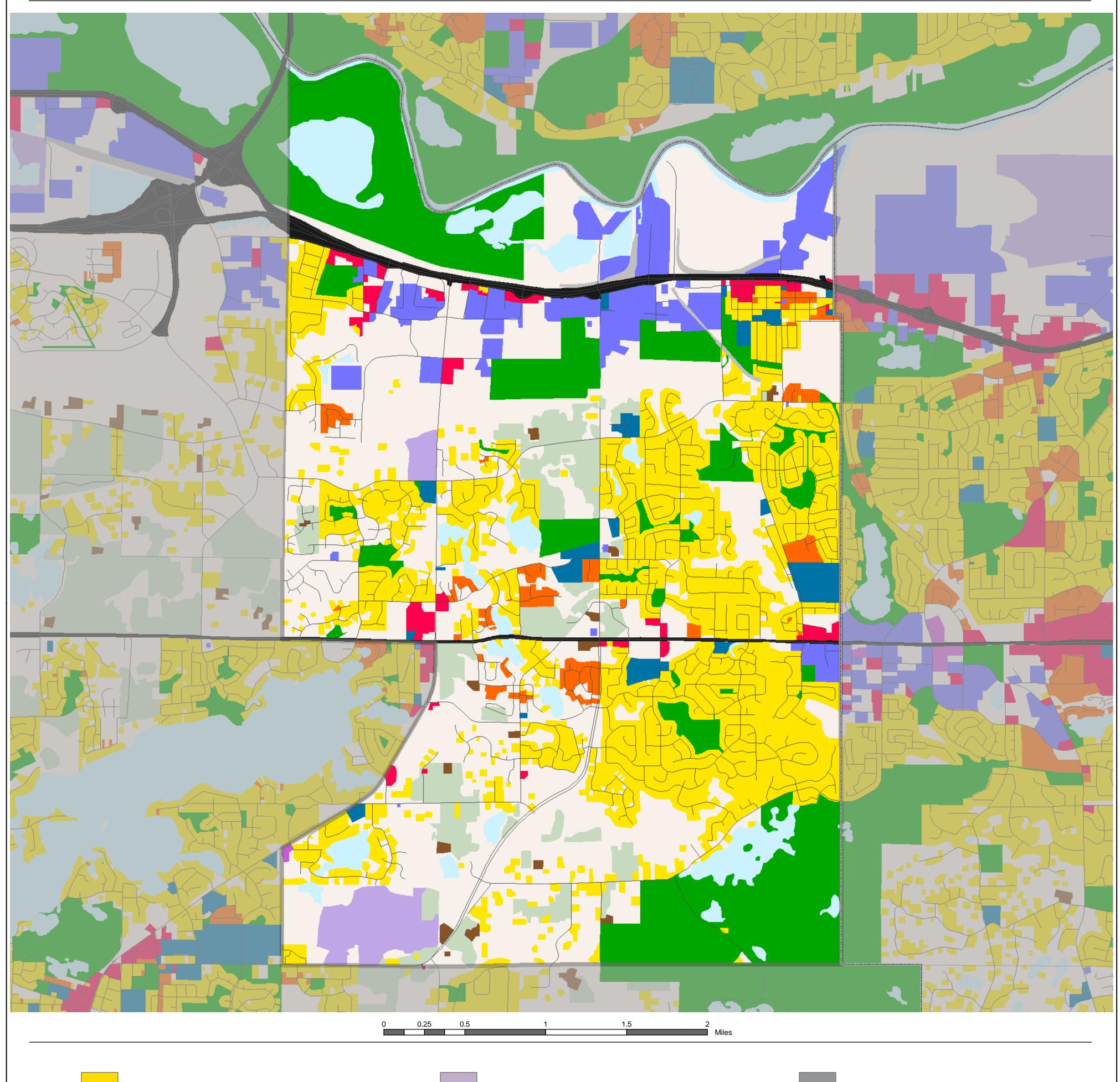
## 2000 Generalized Land Use Savage





Extractive -gravel pit and quarry

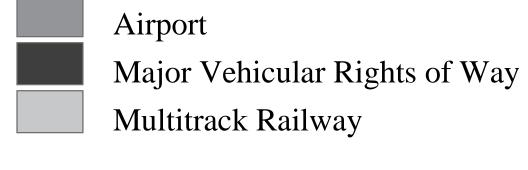
Farmstead

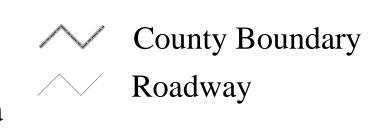
Water

Undeveloped

Agricultural

Park, Recreational, or Preservation Area









Data Sources:

2000 Aerial Imagery, 1997 Land Use Delineations,
The Lawrence Group's Road Centerline Data,
2000 Parcel Data from all Seven Metropolitan Counties,
Reverse Directories, Field Checks, Community Feedback